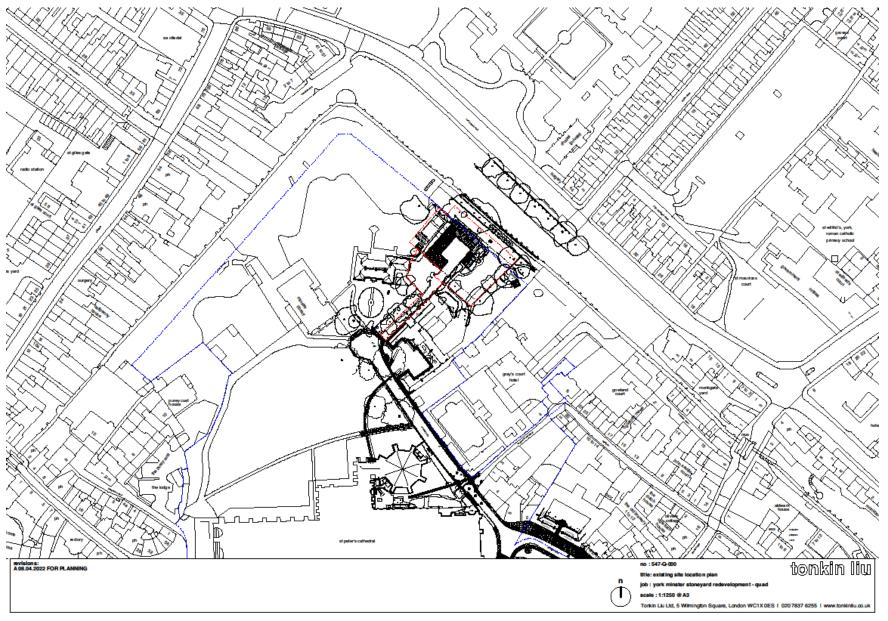


### Planning Committee B

22/00803/FUL and 22/00804/LBC
The Deanery Minster Yard

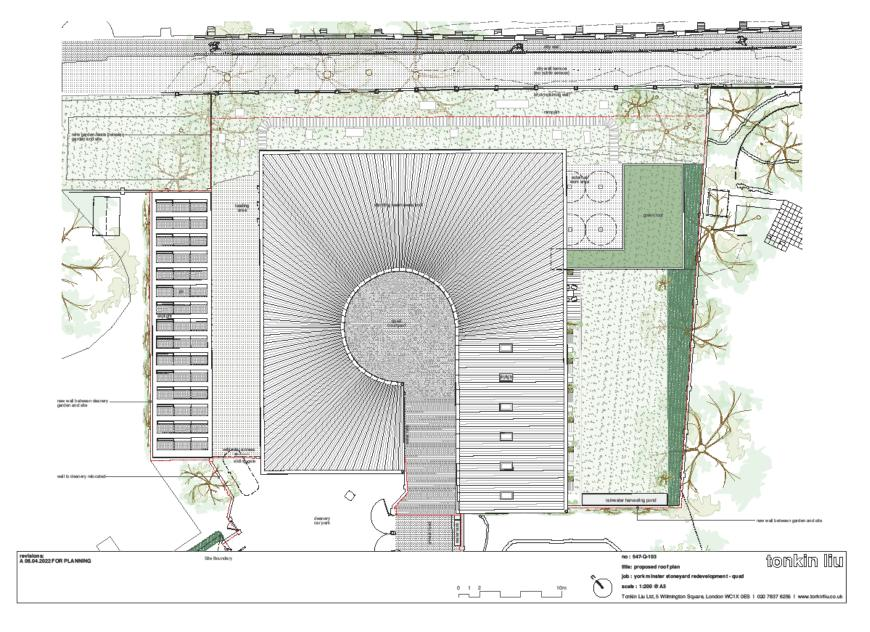
## Site Location Plan



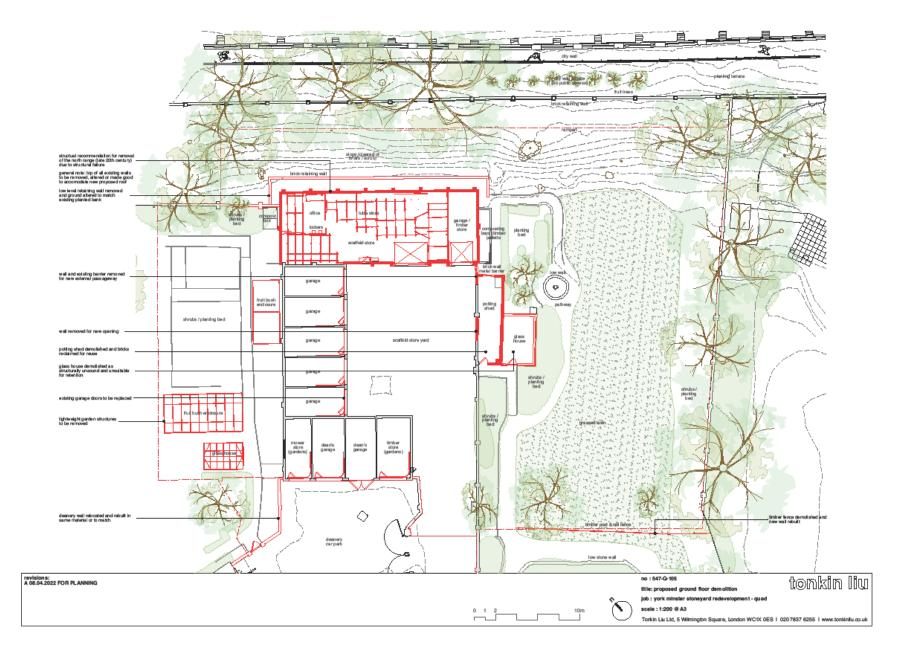
#### Google 'Globe View' Image



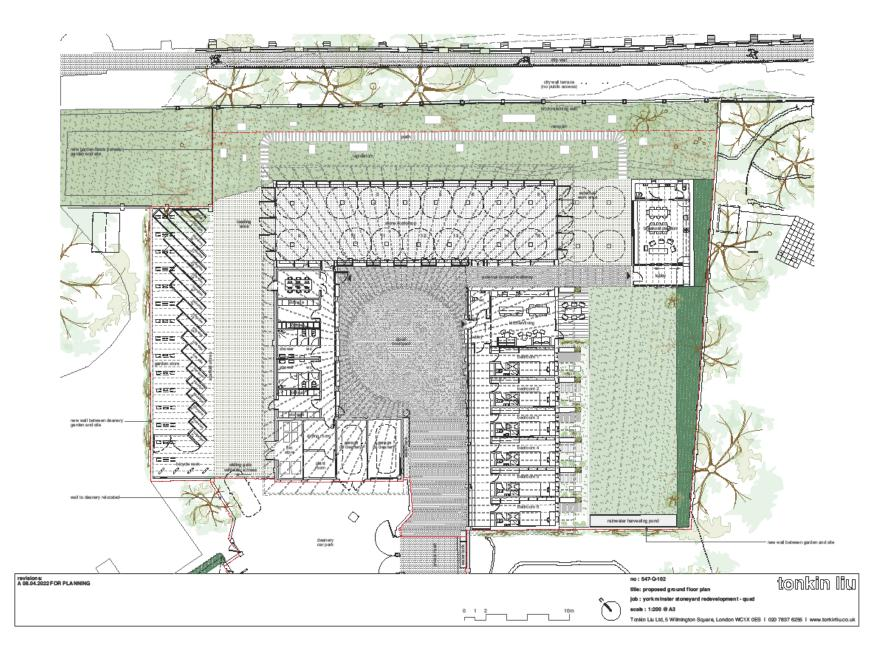
#### Site plan



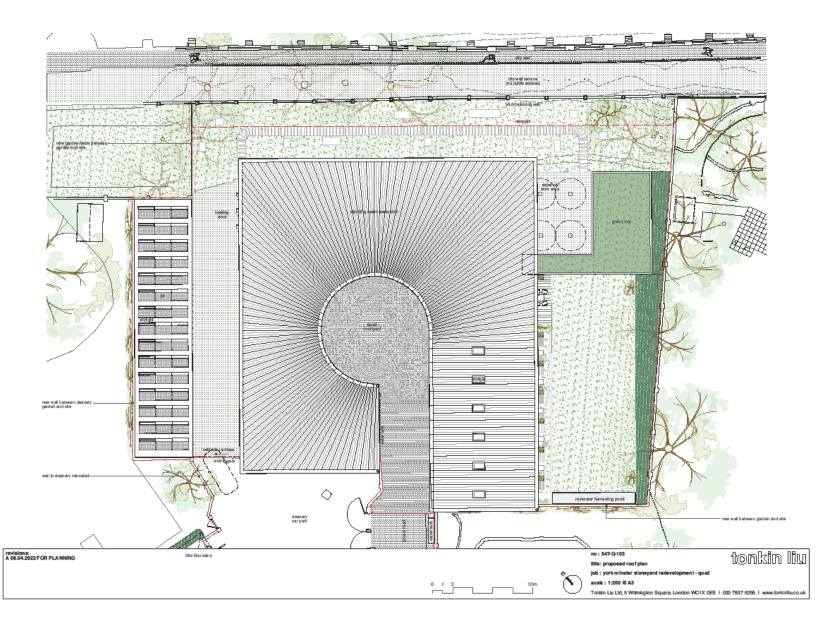
#### Existing site plan And demolition plan



## Proposed Ground floor plan



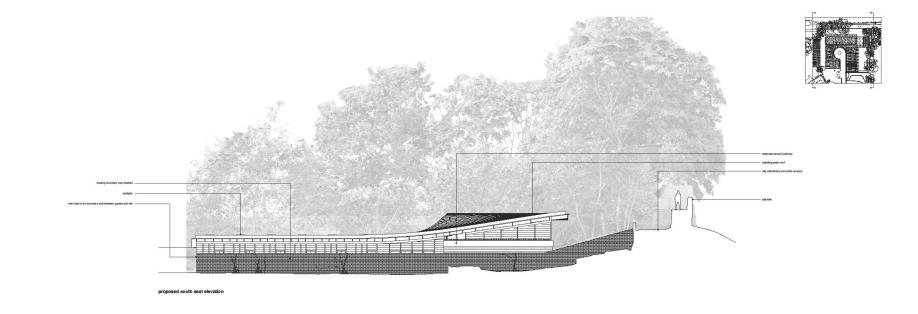
#### Proposed Roof plan

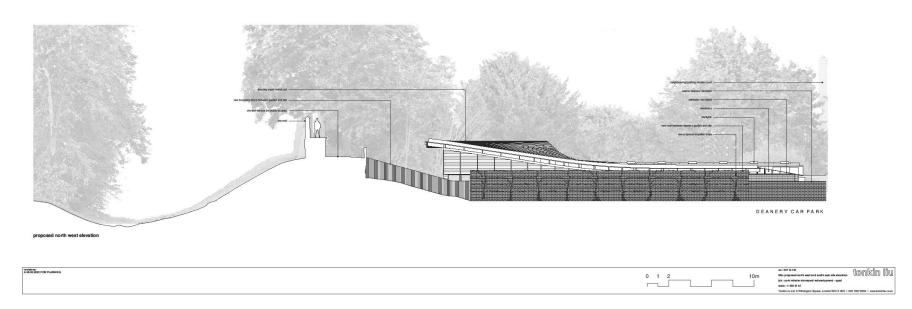


## Proposed SW and NE elevations




#### Proposed NW and SE elevations

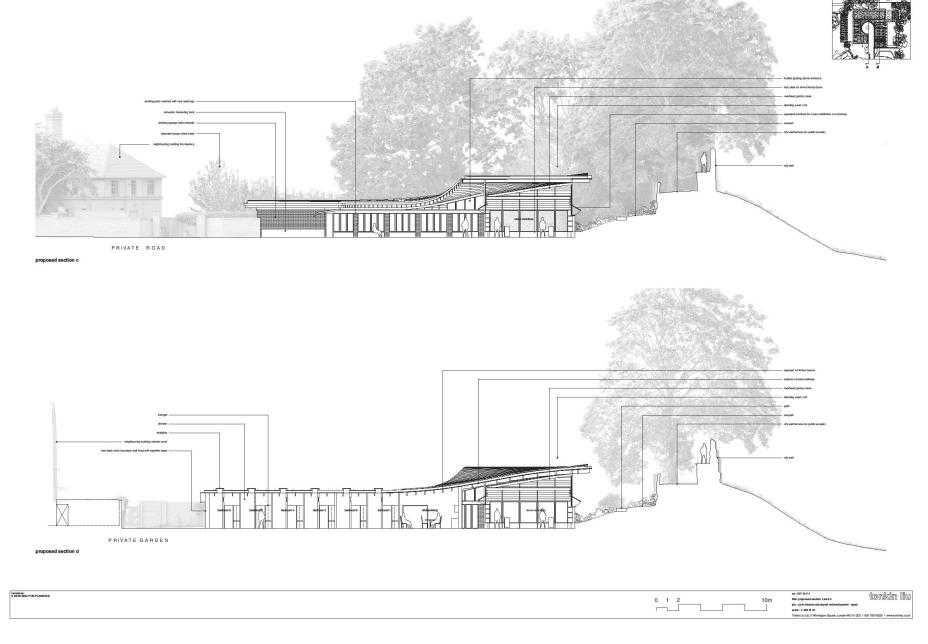




# Proposed Cross-Sections



## Proposed Cross-sections





#### Proposed Breakout Pavilion and Scaffold Store

